

Core Strategy Scoping

Focus Group Flyers

April 2007

Forward Planning Section
Planning, Health & Environment Division
Wyre Forest District Council
Duke House
Clensmore Street
Kidderminster
Worcestershire
DY10 2JX



CONTENTS

1.	Arts, Design & Heritage Flyer	Pgs.	1 - 2
2.	Economic Prosperity Flyer	Pgs.	3 - 4
3.	Environment & Floodrisk (Combined) – Flyer	Pgs.	5 - 6
4.	Housing Flyer	Pgs.	6 - 8
5.	Local Strategic Partnership Theme Leads Flyer	Pgs.	9 - 10
6.	Nature & Biodiversity Flyer	Pgs. 1	1 - 12
7.	Leisure & Open Space Flyer	Pgs. 1	3 - 14
8.	Transport Topic Flyer	Pgs. 1	5 - 16
9.	Rural Issues Flyer	Pgs. 1	7 - 18



core strategy: issues & options scoping

Raising the stakes: the importance of art & design in:

- Identity
- Accessibility
- Ecology & Environment
- Economy & Society

involving communities

distinctive places...

design... linking with place identity







regeneration

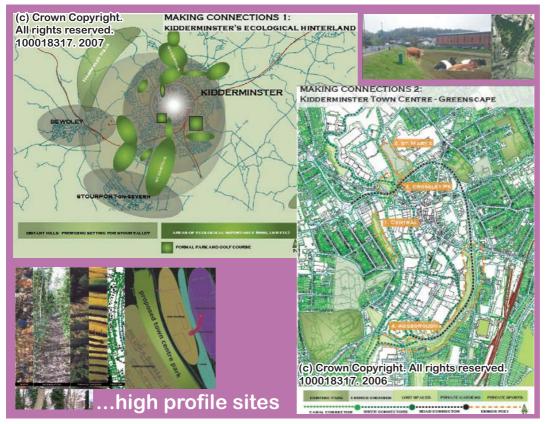
heritage

forest carpets canals rivers kidderminster stourport pride

active spaces...

bewdley accessible

Arts, Design and Heritage focus group: april 2007



connecting place with spaces

new public buildings: ...wfdc sing

buildings: healthcare...
...wfdc single site, schools social housing, community.

landscapes...

streetscapes



This leaflet raises a number of possible key issues to consider in advance of the Arts Design and Heritage Focus Group meeting being held at Wyre Forest District Council's Duke House offices on the 12 April 2007. For more background on the issues please see the more detailed accompanying Topic Paper. For more information about the LDF process please contact: the Forward Planning team at: Duke House, Clensmore Street, Kidderminster Worcs. DY10 2XJ. Tel. 01562 732549 or email: forward.planning@wyreforestdc.gov.uk





core strategy: issues & options scoping

Recognising the economic role & potential?

british sugar... ...town centre

kidderminster

The three towns

Creating a quality business setting at the former British Sugar site and wider Stourport Road to meet the modern day needs of the District's existing business community and to help attract inward investment. Overcoming congestion hotspots...

Transforming the evening economy of Kidderminster and putting the town on the regeneration map along with the Market Towns and Rural Regeneration Zone. Could the town centre play a more significant tourism role? For the many visitors drawn to the areas attractions including the safari park, nature and heritage assets and severn valley railway. Providing further opportunities for office development, leisure, shopping and living with improved quality space.

key issues...

- > low wages
- > low house prices
- > low education attainment
- > pockets of acute deprivation
- > regeneration urgently needed > lack of investment in infrastructure



... building the capacity to make a difference!

a place for...
...visitors &
business

Connecting attractions spatially: Bewdley & Stourport, River Severn & Wyre Forest...

...Safari Park & Lion King (at KTC.3 cinema); Severn Valley Railway - model exhibitions (glades) etc.

... CONNECTING Kidderminster into the tourism landscape

Economic Prosperity focus group: april 2007

district issues

What does the future hold for the District's Economy come 2026?

High technology manufacturing; research & development; knowledge economy; medical technologies; distribution; call centres; offices & services...

Regional Strategies

- > economic
- > spatial

Priority? Preparing Kidderminster regeneration prospectus - identifying opportunities & mapping them

bewdley



Bewdley Development Trust...

load street

Realising the potential of key town centre sites including the proposals for the redevelopment of Load Street to deliver combined community facilities.

Recognising the important work of Bewdley Development Trust.

stourport

canal basins

Continuing to support the renaisance of Stourport... managing its transition towards 'heritage' based tourism and capitalising on the unique canal basins.

...Stourport Forward

rural areas

...Rural Regeneration Zone

- > Farm Diversification
- > Market Towns Initiative (Bewdley & Stourport)
- > Bewdley Business Park
- > Forestry
- > Tourism

wyre forest severn valley



This leaflet raises a number of possible key issues to consider in advance of the Economic Prospertity Focus Group meeting being held at Wyre Forest District Council's Duke House offices on the 18th April 2007. For more background on the issues please see the more detailed accompanying Topic Paper. For more information about the LDF process please contact: the Forward Planning team at: Duke House, Clensmore Street, Kidderminster Worcs. DY10 2XJ. Tel. 01562 732549 or email: forward.planning@wyreforestdc.gov.uk



core strategy: issues & options scoping

Water Resources

Water Consumption

Water Pollution

Protect Aquifers

Staffordshire & Worcestershire Canal

Safeguarding and enhancing the canal conservation area

Making the most out of the District's resources

Sources?
Sustainability?
SUDS?



Ensuring development does not adversely impact on floodrisk

Different forms of flooding

- River
- Land
- Groundwater
- Sewers
- Reservoirs, canals and other artificial sources



Further flood alleviation schemes?

District based Strategic Flood Risk Assessment

Environment & Floodrisk focus group: april 2007

Raising awareness and importance of:

- 1. Sustainable Construction
- 2. Renewable Energy
- 3. Pollution Control & Waste Minimisation

educating communities



- Reducing impact
- Code for Sustainable Homes
- Promoting Energy Efficiency
 - 2. Renewable Energy Increasing use of renewables





3. Pollution Control & Waste Minimisation

- Minimise waste created
- Maximise recycling
- Minimise pollution arising fro development
- Increase composting
- Reduce pollution (light and noise)



Facilitating town centre regeneration adaptation & design quality...

regeneration

sustainability
alternatives



This leaflet raises a number of possible key issues to consider in advance of the Environment and Floodrisk Focus Group meeting being held at Wyre Forest District Council's Duke House offices on the 10th April 2007. For more background on the issues please see the more detailed accompanying Topic Paper. For more information about the LDF process please contact: **the Forward Planning**

team at: Duke House, Clensmore Street, Kidderminster Worcs. DY10 2XJ. Tel. 01562 732549 or

email: forward.planning@wyreforestdc.gov.uk



core strategy: issues & options scoping

Understanding the Housing Issues within the Wyre Forest

Affordable Housing

including affordable rural housing

...design & regeneration: delivering quality residential environments

Location of
Development?
Kidderminster
Stourport
Bewdley
Rural







Type of Development

- Flats?
- Terraces?
- Semi Detached?
- Detached?

Increasing the vitality of town centres by reintroducing residential areas, in appropriate locations

sustainable:

locations, development, materials

Housing focus group: april 2007

Rural Homes

Live Work Units?

Residential Barn Conversions

Ensuring Affordable units in rural areas




Eco-Homes

What is the scope for eco-homes within the District? Location, size, scale

Mixed - Use

Encourage mixed use development to help aid regeneration, especially within the town centres - creation of sustainable environments



Gypsy and Traveller Accommodation

Ensuring appropriate measures are taken to accommodate Gypsies and Travellers



This leaflet raises a number of possible key issues to consider in advance of the Housing Focus
Group meeting being held at Wyre Forest District Council's Duke House offices on the 17th April
2007. For more background on the issues please see the more detailed accompanying Topic Paper.
For more information about the LDF process please contact: **the Forward Planning team at: Duke**

House, Clensmore Street, Kidderminster Worcs. DY10 2XJ. Tel. 01562 732549 or email: for-

ward.planning@wyreforestdc.gov.uk



core strategy: issues & options scoping

Building Stronger Communities...

The core strategy can help all partner agencies deliver

priorities...

Environment

- Education and Training
- Economy
- Health
- Crime and Safety
- Arts ...making connections

ections

...a delivery vehicle and spatial plan for the local strategic partnership community strategy

Kidderminster 'ARC of Opportunity'

RECOGNISING OUR ASSETS

- Horsefair, Broadwaters, Greenhill
- Town Centre
- Oldington and Foley Park
- Kidderminster Prospectus



Putting Kidderminster on the map...

Helping to tackle deprivation and deliver regeneration

- Horsefair and Broadwaters Partnership
- Oldington and Foley Park Neighbourhood
 Management Pathfinder

Local Strategic Partnership focus group: april 2007

Market Towns - Stourport and Bewdley



- Community facilities
- Health services
- Meeting local needs



Rural Renaissance

- Access to urban centres
- Bewdley Business Park
- Wyre Forest
- Rural economic strategy



...fostering the seperate identities of the District's diverse communities

Stronger communities... Meeting the needs of children and young people...

Improving health and wellbeing...

Communities that are safe...

Economic success that is shared by all...

A better environment for today and tomorrow...



This leaflet raises a number of possible key issues to consider in advance of the Local Strategic Partnership Focus Group meeting being held at Wyre Forest District Council's Duke House offices on the 17th April 2007. For more background on the issues please see the more detailed accompanying Topic Paper. For more information about the LDF process please contact: **the Forward Planning**

team at: Duke House, Clensmore Street, Kidderminster Worcs. DY10 2XJ. Tel. 01562 732549 or email: forward.planning@wyreforestdc.gov.uk



core strategy: issues & options scoping

Key ecological & geological opportunities:

- 1. Rivers, streams & pools
- 2. Canals & other connectors
- 3. Geo Park gateways
- 4. Nature reserves & SSSI's
- 5. Garden ecology



1. rivers, streams & pools

A real characteristic of the District can be found in its relationship to rivers and streams. Is there real scope to enhance and re-establish this tradition in Kidderminster & Stourport - a possible 'Nature to Heart' initiative!?

Is there scope through development and management to put natural habitats and species richness at the heart of the regeneration strategy for the area? e.g. Connecting Puxton & Wilden Marshes to the Severn... link to education.

2. canals

The Staffs & Worcester Canal built by James Brindley follows the Stour Valley and complements its ecology as a significant connector through the District

3. geopark

Another special character which can almost go unnoticed on almost every approach into the District is the areas distinctive geology... as exposed in the many cuttings on the main approaches...

4. reserves & SSSI's

Maximising through working in partnership the number of habitats in favourable and improving condition...

5. garden ecology

Recognising the potential role of home gardens to urban ecology and species richness and wildlife connectors.

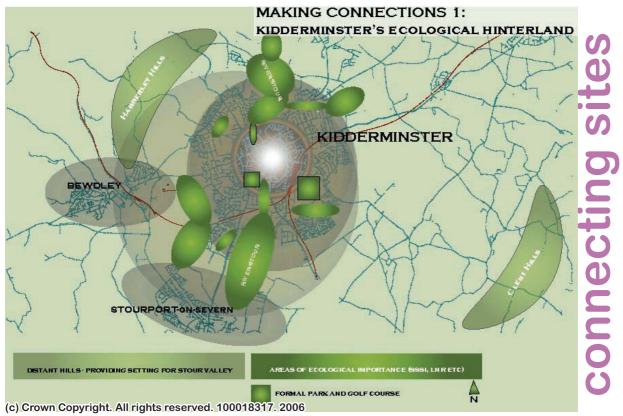
design





...&species

nature & biodiversity focus group: april 2007

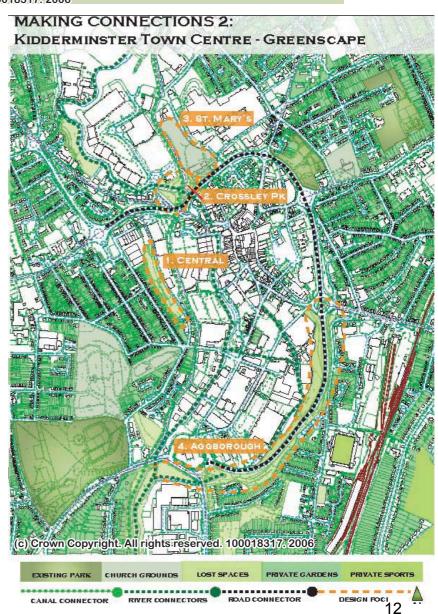


connecting towns with ecological landscape

This leaflet raises a number of possible key issues to consider in advance of the Economic Prosperity & Regeneration Focus Group meeting being held at Wyre Forest District Council's Duke House offices on the 17th April 2007. For more background on the issues please see the more detailed accompanying Topic Paper. For more information about the LDF process please contact:

the Forward Planning team at: Duke House, Clensmore Street, Kidderminster Worcs. DY10 2XJ. Tel. 01562 732549 or email: forward. planning@wyreforestdc.gov.uk







core strategy: issues & options scoping

Understanding sports, leisure and open space issues within the Wyre Forest



Providing Facilities

Need to meet the NPFA minimum standards across the District

...design & regeneration: 'start with the park' make the most of open space opportunities.

Providing Opportunities

Lack of open space within Kidderminster Town Centre

Using green space as a means to tackle obesity



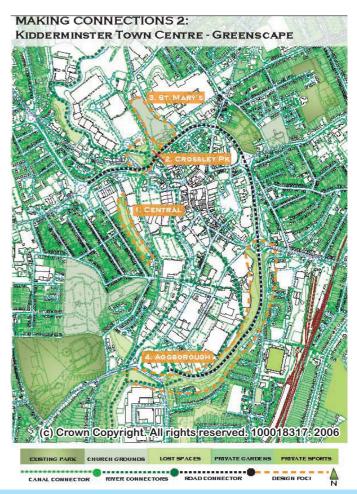
Providing sustainable rural open space?

Sports, Leisure and Open Space focus group: april 2007

Making connections



Making the most out of natural resources



...landscaping & spaces providing a setting for highways & transport routes?





This leaflet raises a number of possible key issues to consider in advance of the Sports, Leisure and Open Space Focus Group meeting being held at Wyre Forest District Council's Duke House offices on the 18th April 2007. For more background on the issues please see the more detailed accompanying Topic Paper. For more information about the LDF process please contact: **the Forward Planning team at: Duke House, Clensmore Street, Kidderminster Worcs. DY10 2XJ. Tel. 01562 732549 or email: forward.planning@wyreforestdc.gov.uk**



core strategy: issues & options scoping

Understanding Transport Issues within the Wyre Forest Kidderminster Railway Station

Improving interchange, particularly with local bus services and other sustainable transport modes



Making Connections

Strategic Road Links



To aid regeneration:

- British Sugar
- Stourport Relief Road
- The Horsefair

Locating development where there are/will be choices in modes of transport available and where it minimises the distance people need to travel

... DESIGN & Regeneration - 'Manual for Streets' - creating a setting for movement?

Congestion

Traffic management in the historic market towns of



Stourport and Bewdley

Need to address Air Quality Management Areas and other areas of poor air quality

Transport focus group: april 2007

Strategic cycle and pedestrian routes - opening up the District's waterways



Providing Sustainable Options

Bus priority infrastructure along key routes such as the A451. (Stourport Road, Kidderminster)

Kidderminster)



Park and Ride site (RSS)?

Travel Plans

Promoting Cycle Lanes



Rural transport - improving choice and accessibility using innovative solutions

Opening up the rail line from Stourport to Hartlebury





This leaflet raises a number of possible key issues to consider in advance of the Transport Focus Group meeting being held at Wyre Forest District Council's Duke House offices on the 11th April 2007. For more background on the issues please see the more detailed accompanying Topic Paper. For more information about the LDF process please contact: **the Forward Planning team at: Duke**

House, Clensmore Street, Kidderminster Worcs. DY10 2XJ. Tel. 01562 732549 or email: for-

ward.planning@wyreforestdc.gov.uk



core strategy: issues & options scoping

Understanding the rural issues within the Wyre Forest

Safeguarding the District's Green Belt and Landscape Protection Area



Farm Diversification - a more proactive approach?



Rural Renaissance

Landscape characterisation

Enhancing local distinctiveness - re-using rural buildings

Interaction between the market towns of Stourport and Bewdley and their hinterlands

Making connections



safeguarding, enhancing, sustainable

Rural Issues focus group: april 2007



Tourism

Sustainable tourism opportunities



Housing

Implementing the rural housing exceptions scheme



Transport

Innovative rural transport solutions



Services

Safeguarding and enhancing local service provision

Future policy for the District's chalet and caravan parks



Earmarking rural settlements for limited housing opportunities



This leaflet raises a number of possible key issues to consider in advance of the Rural Issues Focus Group meeting being held at Wyre Forest District Council's Duke House offices on the 17th April 2007. For more background on the issues please see the more detailed accompanying Topic Paper. For more information about the LDF process please contact: **the Forward Planning team at: Duke**

House, Clensmore Street, Kidderminster Worcs. DY10 2XJ. Tel. 01562 732549 or email: forward.planning@wyreforestdc.gov.uk